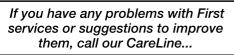
Changes since the last edition Bus 33 Monday to Friday times changed during the Summer period.



CareLine 08457-88 11 55

between 9am & 5pm Monday to Friday Calls charged at local rates



traveline

For public transport information phone **0871 200 22 33**

7am – 8pm Mon to Fri 8am – 8pm Sat, Sun & public holidays Calls cost 10p a minute plus network extras

This timetable is available online at www.tfgm.com

©Transport for Greater Manchester PO Box 429 • Manchester • M60 IHX Summer 2012–Web Only

Printed on coated recycled paper made using 50% recycled fibre from post consumer sources and 50% virgin fibre from sustainable forests.



from 22 July 2012 to 1 September 2012



BUS TIMES

33 63

Easy access on some buses

Serving

Wigan Hindley Atherton Tyldesley Astley Boothstown Worsley Monton Brookhouse Peel Green Eccles Weaste Manchester

Buses run by First Manchester





Further information

Mail-out service and alternative formats

To ask for leaflets to be sent to you, or to request large print, Braille or recorded information visit www.tfgm.com or phone 0871 200 22 33

Easy access on buses



Journeys displaying this symbol in the timetable are run with **low floor** buses which have no steps at the entrance, making getting on and off easier. Where shown, **low floor** buses have a ramp for access and a dedicated space for wheelchairs and pushchairs inside the bus.

The bus operator will always try to provide easy access services where these services are scheduled to run. In case of difficulty, please contact the bus operator.

Service changes

A summary of service changes is available in the following places:

- Website
- Bus Station poster
- Leaflet from outlets


Using this timetable

Timetables show the direction of travel, bus numbers and the days of the week.

- Main stops on the route are listed on the left. Each journey reads down the page.
- Where no time is shown against a particular stop, the bus does not stop there on that journey.
- Check any symbols which are shown and the meanings at the bottom of the page.
- A route plan is also included in this leaflet.

Using the 24 hour clock

Times are shown in four figures. The first two are the hour and the last two are the minutes.



Examples:

0921 is 21 minutes past 9am 2148 is 48 minutes past 9pm

Tickets and information

Bus companies offer a range of tickets for use on their own buses. For travel on any service in the County, use System One tickets, including DaySaver.

Travelshops provide tickets, information and journey planning advice on buses, trains and trams for work and pleasure.

Opening times of Travelshops in the area covered by this leaflet

Eccles Church Street

Mon to Fri 7.30am to 4pm Saturday 8am to 11.45am and 12.30pm to 3.30pm Sunday* Closed

Manchester Piccadilly Gardens

Mon to Sat 7am to 6pm Sunday* 10am to 6pm

Manchester Shudehill Interchange

Mon to Sat 7am to 7.30pm Sunday* 10am to 1.20pm and 2pm to 5.30pm

Wigan Bus Station

- Mon to Sat 8.30am to 1.15pm and 2pm to 4pm Sunday* Closed
- *Including public holidays

Worsley — Eccles — Manchester

Including evening journeys from Wigan and Atherton

Mondays to Fridays

								M	M	M	M	M	
Wigan, Bus Station 🛲 嵀						1753		1900	2000	2100	2200	2300	
Hindley, Bird i'th' Hand						1810		1913	2013	2113	2213	2313	
Atherton, Mealhouse Lane						1824		1927	2027	2127	2227	2327	
Tyldesley, Johnson Street						1830		1932	2032	2132	2232	2332	
Boothstown, Simpson Road						1842		1942	2042	2142	2242	2342	
Worsley, Court House	0603	0618		1803	1823	1848	1917	1947	2047	2147			
Eccles, Interchange 🛲 嵀 📫	0617	0632	and every	1817	1837	1901	1929	1959	2059	2159			
Weaste, Langworthy Road 🛋	0625	0640	15 mins	1825	1844	1908	1936	2006	2106	2206			
Manchester, Piccadilly Gardens 🚥 🗰	0643	0658	until	1843	1901	1925	1948	2018	2118	2218			

Saturdays

											M	M	M	M	M	
Wigan, Bus Station 🛲 嵀									1753		1900	2000	2100	2200	2300	
Hindley, Bird i'th' Hand									1808		1913	2013	2113	2213	2313	
Atherton, Mealhouse Lane									1822		1927	2027	2127	2227	2327	
Tyldesley, Johnson Street									1828		1932	2032	2132	2232	2332	
Boothstown, Simpson Road									1840		1942	2042	2142	2242	2342	
Worsley, Court House	0718	0748	0823	0853	0923	0933		1818	1846	1918	1947	2047	2147			
Eccles, Interchange 🛲 嵀 📫	0731	0801	0836	0906	0936	0947	and every	1832	1900	1929	1959	2059	2159			
Weaste, Langworthy Road 🛋	0740	0810	0845	0915	0945	0959	15 mins	1844	1907	1936	2006	2106	2206			
Manchester, Piccadilly Gardens 🚥 🛍	0753	0823	0858	0928	0958	1013	until	1858	1919	1948	2018	2118	2218			

 $\ensuremath{\mathbb{M}}$ – Journey provided with the financial support of Transport for Greater Manchester.

Connection points: – Bus ≠ – Train 🖆 – Tram

-	-										M	M	M	M	m		
Wigan, Bus Station 🛲 嵀	0800	0900	1000	1100	1200	1300	1400	1500	1600	1700	1800	1900	2000	2100	2200	-	
Hindley, Bird i'th' Hand	0813	0913	1013	1113	1213	1313	1413	1513	1613	1713	1813	1913	2013	2113	2213		
Atherton, Mealhouse Lane	0827	0927	1027	1127	1227	1327	1427	1527	1627	1727	1827	1927	2027	2127	2227		
Tyldesley, Johnson Street	0832	0932	1032	1133	1233	1333	1433	1533	1633	1732	1832	1932	2032	2132	2232		
Boothstown, Simpson Road	0842	0942	1042	1145	1245	1345	1445	1545	1645	1742	1842	1942	2042	2142	2242		
Worsley, Court House	0847	0947	1047	1151	1251	1351	1451	1551	1651	1747	1847	1947	2047	2147			
Eccles, Interchange 🛲 嵀 📫	0859	0959	1059	1205	1305	1405	1505	1605	1705	1759	1859	1959	2059	2159			
Weaste, Langworthy Road 🛋	0907	1007	1107	1212	1312	1412	1512	1612	1712	1806	1906	2006	2106	2206			
Manchester, Piccadilly Gardens 🚥 🛋	0918	1018	1118	1225	1325	1425	1525	1625	1725	1818	1918	2018	2118	2218			

Sundays and Public Holidays

 \mathbb{M} – Journey provided with the financial support of Transport for Greater Manchester.

Connection points: – Bus 老 – Train 🖆 – Tram

Manchester — Eccles — Worsley

Including evening journeys to Atherton and Wigan

Mondays to Fridays

														M	M	M	
													+	+	+	+	
Manchester, Piccadilly Gardens 🚥 🛍	0550	0640	0703	0718	0733	0748		1748	1808	1828	1848	1908	1932	2032	2132	2232	
Weaste, Langworthy Road 🗯	0601	0653	0716	073 I	0747	0802	and every	1802	1822	1842	1902	1922	1943	2043	2143	2243	
Eccles, Interchange 🛲 嵀 📫	0608	0702	0725	0740	0757	0814	15 mins	1814	1834	1854	1914	1934	1949	2049	2149	2249	
Worsley, Court House	0619	0715	0738	0753	0810	0828	until	1828	1848	1908	1928	1948	2001	2101	2201	2301	
Boothstown, Simpson Road													2006	2106	2206	2306	
Tyldesley Square													2016	2116	2216	2316	
Atherton, Punch Bowl													2021	2121	2221	2321	
Hindley, Bird i'th' Hand													2034	2134	2234	2334	
Wigan, Bus Station 📟 <													2047	2147	2247	2347	

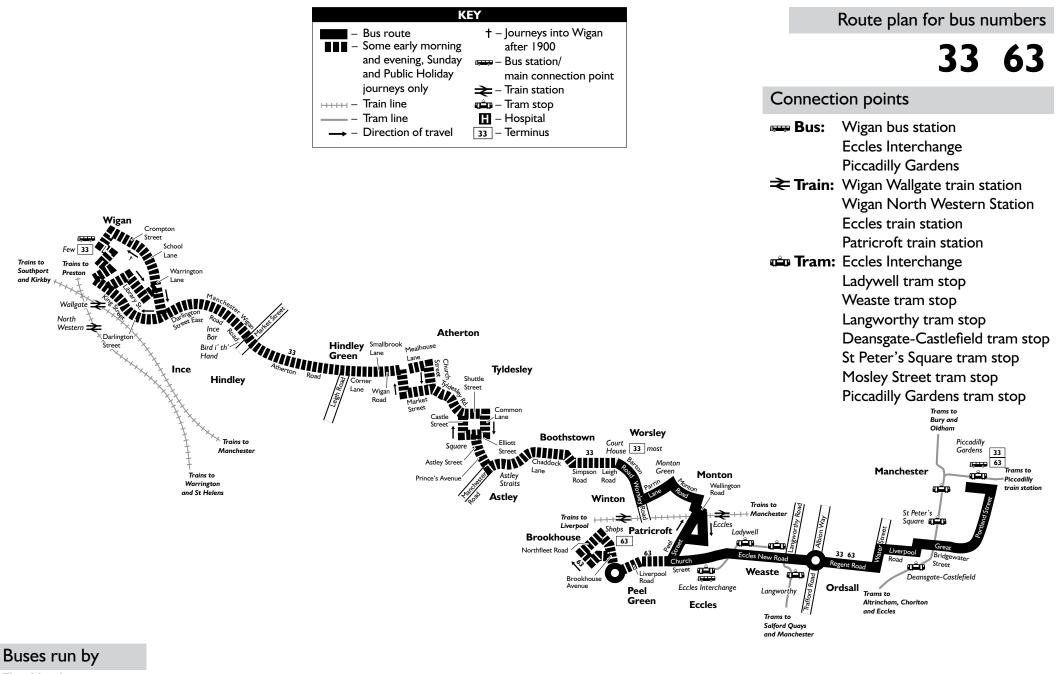
Saturdays

												M	M	M	
											t	+	+	+	
Manchester, Piccadilly Gardens 🚥 🛍	0803	0833	0903	0933	1003		1748	1808	1833	1903	1932	2032	2132	2232	
Weaste, Langworthy Road 🛋	0816	0846	0917	0947	1017	and every	1802	1822	1847	1914	1943	2043	2143	2243	
Eccles, Interchange 🛲 老 🗰	0825	0855	0929	0959	1029	15 mins	1814	1834	1859	1921	1949	2049	2149	2249	
Worsley, Court House	0838	0908	0943	1013	1043	until	1828	1848	1913	1932	2001	2101	2201	2301	
Boothstown, Simpson Road							-				2006	2106	2206	2306	
Tyldesley Square											2016	2116	2216	2316	
Atherton, Punch Bowl											2021	2121	2221	2321	
Hindley, Bird i'th' Hand											2034	2134	2234	2334	
Wigan, Bus Station 📟 ₹											2047	2147	2247	2347	

M – Journey provided with the financial support of Transport for Greater Manchester.

† – Runs via School Lane and Crompton Street in Wigan town centre **not** Library Street

Connection points: 🛲 – Bus 嵀 – Train 📫 – Tram



First Manchester

Wallshaw Street Oldham OLI 3TR Telephone 0161 627 2929 Contains Ordnance Survey data ©Crown copyright and database right 2010 ©0100022610 Transport for Greater Manchester 2012

Transport for Greater Manchester uses reasonable endeavours to check the accuracy of information published and to publish changes to information in a timely manner. In no event will Transport for Greater Manchester be liable for any loss that may arise from this information being inaccurate.

Sundays and Public Holidays

											M	M	M	M
										t	t	+	+	+
Manchester, Piccadilly Gardens 🛲 📫	0937	1037	1137	1237	1337	1437	1537	1637	1737	1837	1932	2032	2132	2232
Weaste, Langworthy Road 📫	0948	1048	1148	1248	1348	1448	1548	1648	1748	1848	1943	2043	2143	2243
Eccles, Interchange 📟 २ 📫	0954	1054	1154	1255	1355	1455	1555	1654	1754	1854	1949	2049	2149	2249
Worsley, Court House	1006	1106	1206	1308	1408	1508	1608	1706	1806	1906	2001	2101	2201	2301
Boothstown, Simpson Road	1011		1211	1314	1414	1514	1614	1711	1811	1911	2006	2106	2206	2306
Tyldesley Square 0919	1021	1121	1221	1325	1425	1525	1625	1721	1821	1921	2016	2116	2216	2316
Atherton, Punch Bowl 0924	1026	1126	1226	1331	1431	1531	1631	1726	1826	1926	2021	2121	2221	2321
Hindley, Bird i'th' Hand 0937	1039	1139	1239	1344	1444	1544	1644	1739	1839	1939	2034	2134	2234	2334
Wigan, Bus Station = ₹ 0950	1052	1152	1252	1357	1457	1557	1657	1752	1852	1952	2047	2147	2247	2347

M – Journey provided with the financial support of Transport for Greater Manchester.

† – Runs via School Lane and Crompton Street in Wigan town centre **not** Library Street

Connection points: – Bus ≠ – Train 🖆 – Tram

Mondays to Fridays

		Ġ.	Ę.	Ę.	Ę.	Ŀ.
		M	M	M	M	M
Brookhouse, Shops	0517	1925	2025	2125	2225	2325
Eccles, Interchange 🛲 २ 📫	0525	1932	2032	2132	2232	2332
Eccles New Road/Weaste Road 🛋	0529	1937	2037	2137	2237	2337
Regent Road/Oldfield Road	0533	1941	2041	2141	2241	2341
Manchester, Piccadilly Gardens 🛲 📫	0545	1952	2052	2152	2252	

Saturdays

•	Ė.	Ę.	Ę.	Ę.	ę.
	Ŵ	Ň	Ň	Ň	Ŵ
Brookhouse, Shops	1925	2025	2125	2225	2325
Eccles, Interchange 🛲 २ 📫	1932	2032	2132	2232	2332
Eccles New Road/Weaste Road 🛋	1937	2037	2137	2237	2337
Regent Road/Oldfield Road	1941	2041	2141	2241	2341
Manchester, Piccadilly Gardens 🚥 🗰	1952	2052	2152	2252	

Sundays and Public Holidays

· · · · · · · · · · · · · · · · · · ·	£.	Ġ.	Ġ.	£.	£.	Ê.	F	£.	Ê.	Ê.	Ę.	Ê.
	M	M	M	M	M		M		M	M	M	M
Brookhouse, Shops	1014	1124	1234	1344	1454	1604	1714	1824	1925	2025	2125	2225
Eccles, Interchange 🛲 嵀 📫	1025	1135	1245	1355	1505	1615	1725	1835	1932	2032	2132	2232
Eccles New Road/Weaste Road 📫	1030	1140	1250	1400	1510	1620	1730	1840	1937	2037	2137	2237
Regent Road/Oldfield Road	1033	1143	1253	1403	1513	1623	1733	1843	1941	2041	2141	2241
Manchester, Piccadilly Gardens 📟 🗰	1045	1155	1305	1415	1525	1635	1745	1855	1952	2052	2152	2252

 \mathbb{M} – Journey provided with the financial support of Transport for Greater Manchester.

Connection points: – Bus 老 – Train 🖆 – Tram

c – **Easy access bus.** See inside front cover of this Bus Times leaflet for details.

Green ecobuses run on this route

Diesel-electric hybrid vehicles use less fuel and produce lower emissions than standard buses

Mondays to Fridays

	Ę.	Ę.	Ę.	Ę.
	M	M	M	M
Manchester, Piccadilly Gardens 📟 🛍	1957	2057	2157	2257
Regent Road/Oldfield Road	2006	2106	2206	2306
Eccles New Road/Weaste Road 🛋	2011	2111	2211	2311
Eccles, Interchange 🛲 嵀 📫	2016	2116	2216	2316
Brookhouse, Shops	2025	2125	2225	2325

Saturdays

•	Ė.	Ę.	Ę.	Ę.	Ę.
	œ.	Ŵ	Ŵ	Ŵ	Ŵ
Manchester, Piccadilly Gardens 🚥 📫	1857	1957	2057	2157	2257
Regent Road/Oldfield Road	1906	2006	2106	2206	2306
Eccles New Road/Weaste Road 🛱	1911	2011	2111	2211	2311
Eccles, Interchange 🛲 嵀 📫	1916	2016	2116	2216	2316
Brookhouse, Shops	1925	2025	2125	2225	2325

Sundays and Public Holidays

•	Ľ.	F	£.	F	Ę.	F	£.	Ê.	Ê.	£	F	Ê.
	M	M	M	M	M	M	M	M	M	M	M	M
Manchester, Piccadilly Gardens 📟 🗰	1050	1200	1310	1420	1530	1640	1750	1857	1957	2057	2157	2257
Regent Road/Oldfield Road	1058	1208	1318	1428	1538	1648	1758	1906	2006	2106	2206	2306
Eccles New Road/Weaste Road 📫	1104	1214	1324	1434	1544	1654	1804	1911	2011	2111	2211	2311
Eccles, Interchange 🛲 嵀 📫	1109	1219	1329	1439	1549	1659	1809	1916	2016	2116	2216	2316
Brookhouse, Shops	1120	1230	1340	1450	1600	1710	1820	1925	2025	2125	2225	2325

 $\ensuremath{\mathbb{M}}$ – Journey provided with the financial support of Transport for Greater Manchester.

Connection points: – Bus 老 – Train 🖆 – Tram

c – **Easy access bus.** See inside front cover of this Bus Times leaflet for details.

Green ecobuses run on this route

Diesel-electric hybrid vehicles use less fuel and produce lower emissions than standard buses